The Cone Fire September 2002

Â

These Slides were originally intended for a technical audience familiar with fire science.

They were excerpted and re-edited by Mark Vande Pol for a more general audience with my comments. They do not represent, nor are they endorsed by the US Forest Service.

Some photographs were distributed among more slides to make them bigger for your computer screen. None were "PhotoShopped" by me in any way.

No graphical features were added except annotations for clarity.

All additional information was obtained from the Forest Service at the source links provided.

**Original Slides from:** 

Effects of thinning and prescribed fire on wildfire severity

> **Cone Fire** September 2002

Blacks Mountain Experimental Forest

**Photographers:** 

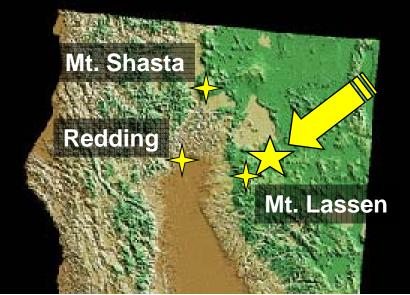
Carl Skinner Martin Ritchie Todd Hamilton Julie Simons

USDA Forest Service, Pacific Southwest Research Station, Redding CA The Cone Fire began accidentally. It spread into a research forest where there had been an ongoing project to assess ecological responses to stand structure.

It was NOT a project designed to test fire hazard reduction treatments.

The results demonstrate the importance of stand structure upon fire survivability.





### Location of Blacks Mountain Experimental Forest

#### Blacks Mountain Background Information (Source information at link)

- Interior Mixed Conifer & Ponderosa Pine
  - 3-12 feet of soil over volcanic basalt
  - 11 inches annual precipitation, 90% winter snow, 10% summer showers
  - Temperatures vary from 15-100° F
- Historic Fire Regime: Aboriginal tribes set frequent low intensity fires, followed by
- A 20<sup>th</sup> Century history of fire suppression begun under...
- Lassen National Forest, established under the US Forest Service, US Department of Agriculture, in 1905
- Established as a research forest in 1934

# Fire-History Analyses Show Large, low-to-moderate intensity fires were historically frequent at Blacks Mountain

Coverage	Median Interval	Range
100s ha (ac)	7-10.5 yrs	2–16.5 yrs
1,000s ha (ac)	11 yrs	7-17 yrs
10,000s ha (ac)	19 yrs	13–35.5 yrs

# 33 Fire Scars

R

R

# Changes in Stand Structure over 74 Years of Forest Service Management



Blacks Mountain started out as a forest similar to what most people would like to see. The US government "preserved it for the future."



At that time, "preservation" did not include fire, in part, because the public doesn't want to vacation in a burned stand. Trees just want light, soil, and water; and don't particularly care what the public wants. They just grow.

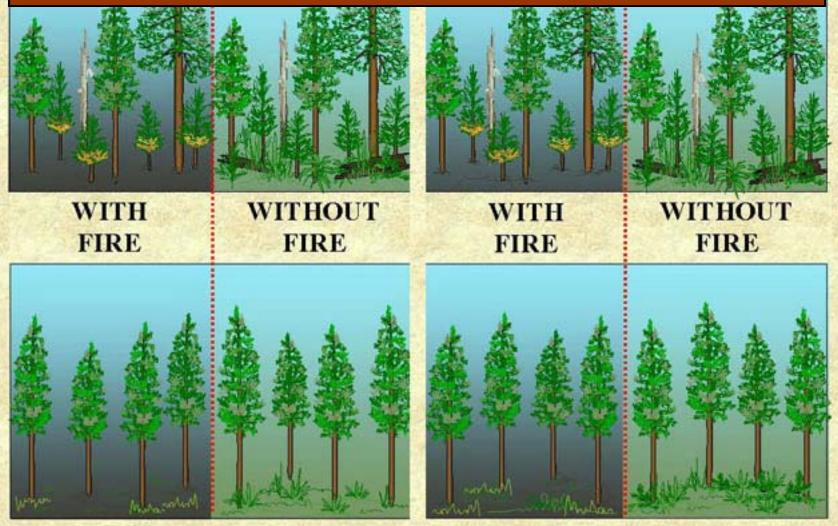




And kept growing until it was an obvious problem. At least in this case, because this is a government experimental forest, the scientists had the option to manage it. So, they set up a three-variable, extreme-vertex experiment with 8 possible combinations.

### **HIGH STRUCTURAL DIVERSITY**

# **Blacks Mountain Experiment Design**



GRAZING

NO GRAZING

LOW STRUCTURAL DIVERSITY

# High Structural Diversity - No Prescription Burn

**Pre-Fire** 

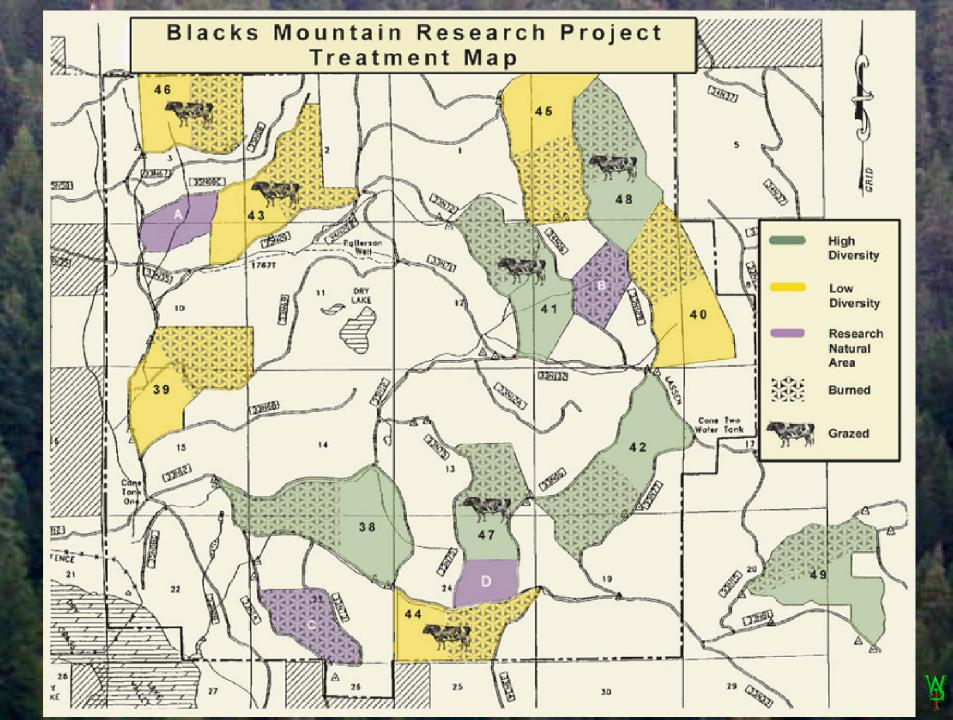


# High Structural Diversity – Prescription Burn

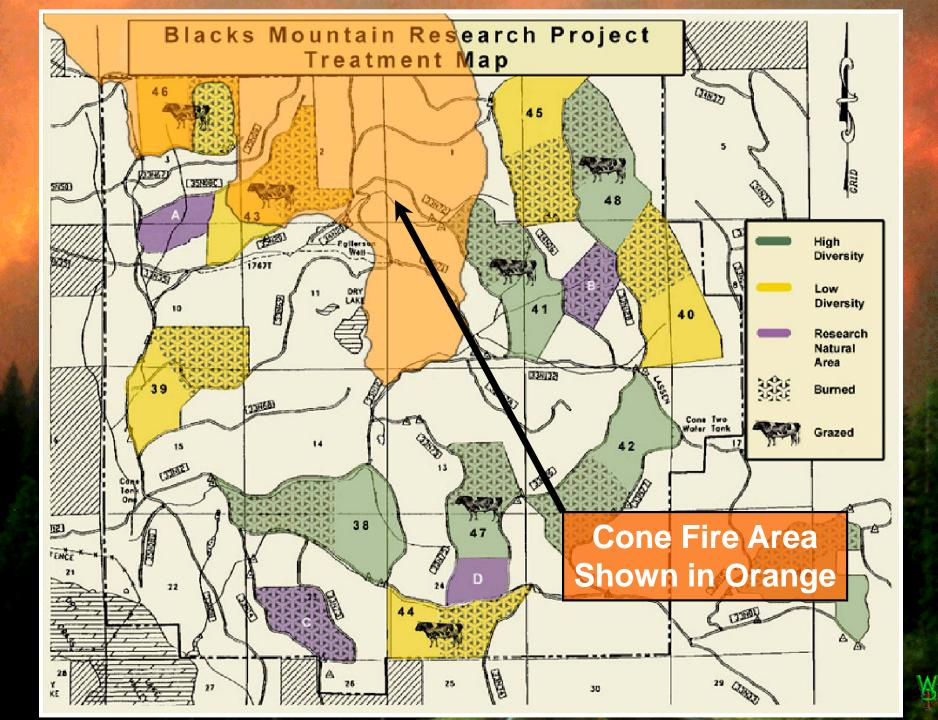


# Low Structural Diversity – No Prescription Burn





Cone Fire September 2002



### Unthinned

Thinned 1998 Prescription Burn 2000

### Unthinned

# Thinned Mid 1980s No Prescription Burn

The thing to notice here is not just that there is a difference, but that no matter which management method they chose, they were all superior to the usual option demanded by environmental groups, commonly called "the no action alternative."

# Unthinned

# Thinned + Prescription Burn

Unit 41 – High Structural Diversity



## Unit 43 - Low Structural Diversity After the Cone Fire

### Unthinned

### Unthinned

### **Thinned – Prescription Burn**

#### **Thinned – No Prescription Burn**

## Unit 43 Low Structural Diversity - After the Cone Fire




## Unit 43 – Untreated





# **After Cone Fire**



I have a question for you as a reader:

The Forest Reserve Act of 1891 was justified as a way to preserve forests for the future. The legislation was introduced as new material in a conference committee<sup>1</sup> (which is illegal; it was effectively snuck through Congress with few knowing they were voting for an unconstitutional expansion of Federal control of land use<sup>2</sup>). For over 100 years, the taxpayer has thus subsidized the timber industry with free R&D, paying for everything from tree ring studies, entomology, aerial photographs, soils testing, road engineering, and goodness knows how many reports. In latter years, by far the biggest expense has been in legal costs, fighting environmental lawsuits effectively directed to prevent the Forest Service from doing anything to manage a forest.

As far as actual field expenses are concerned, by far the largest is firefighting. The Forest Service has been fighting fires for over 100 years. In 2007 alone, the Forest Service spent some \$2 billion fighting fires.

Here's the question:

Don't you think that after managing forests for 120 years, after spending all that money on research, and after all that firefighting experience, the scientists at the Pacific Southwest Research Station knew very well what was likely to happen if a fire came to Blacks Mountain? Don't you think that they knew that if they thinned the forest it would have a better chance of surviving a fire?

#### Sure they did.

I'll bet a good many Forest Service employees are just as disgusted with this mess as anybody, (although there are an increasing number who just want to let it burn and start over).

So, what if we just let the National Forests burn?

For the most part, that is the current policy, per the preferences of the Sierra Club, the Wilderness Society, and others. Since this policy, an average of over 6 million acres burns every year.

Sometimes it works.

A lot more of the time, the policy is a disaster, as you will see.

Now, here's the question to ponder:

Guess who gets to log while the US Forest Service wastes its budget in court and burns its inventory? Who pays for the consequences in higher prices for wood products and the ecological consequences of catastrophic fire? The latter are serious, as you will soon see.

# More Picture Books by Mark Edward Vande Pol

#### **Quick Reads**

#### **Range Management**

- Zion National Park
- Canyonlands National Park
- **Deseret Ranch**

#### **Fuels Management, Succession Run Amok**

- The Cone Fire (the benefits of active forestry)
- The Warm Fire (what happens without it)
- Fire Aftermath: Mesa Verde National Park
- The Croy and Summit Fires

### Meaty, But More Rewarding

#### Wildergarten

#### Socio-Ecological Paradigms Environmental Consequences

- Meadow Encroachment in Yosemite Valley
- Living Sheepishly Why we need a culture of animal husbandry
- Death by Natural Causes: Yellowstone National Park Predation management is not an option
- Sustained Development Cities are becoming prisons
- Katrina: What Did You Expect? Environmental bureaucracy can be deadly

This is 30 chapters introducing the 28-year native plant restoration project on our property. Here you will learn what was discovered, what I did about it, and how. It also presents newly discovered ecological principles underlying why I chose to do what I did. This gets technical. This book will explain why restoration land management should be a major industry, one that could transform our society and possibly save our country both militarily, socially, and economically. Here you will learn how environmental "protection" is inducing the mass-extinction of the native seed bank. Here you will read the most intensive biological history of coastal California you will ever find, anywhere. Here you will learn newly discovered principles of soils management, that may be widely applicable.

# OTHER WRITINGS BY MARK EDWARD VANDE POL:

Natural Process: That Environmental Laws May Serve the Laws of Nature,

©Wildergarten Press, 2001, 454pp, ISBN: 0-9711793-0-1, LOC Control #2001092201. http://www.naturalprocess.net

#### Shemitta: For the Land is Mine,

©Wildergarten Press, 2009. Contains: 217pp text, 980pp overall, 14 picture books, 2 tables, 963 photographs, 9 maps, 2 drawings, 2 charts, 145 footnotes, 358 citations, and 216 other source references, not including external Internet links. ISBN 978-0-9711793-1-8. http://www.shemitta.com

#### Articles at Wildergarten Press: collected writings on

Constitutional history Regulatory racketeering by tax-exempt "charitable" foundations Environmental Politics Education Policy Cultured Conservatism

#### References

**Other Writings** 

Wildergarten.org HOME

Suggestions and comments

#### Notes:

- 1. Steen, Harold K.; *The US Forest Service, A History,* University of Washington Press, Seattle, 1976, pp26-27.
- 2. Constitution for the United States of America, Article I (describing powers of Congress), Section 8, Paragraph 16, "To exercise exclusive Legislation in all Cases whatsoever, over such District (not exceeding ten Miles square) as may, by Cession of particular States, and the Acceptance of Congress, become the Seat of the Government of the United States, and to exercise like Authority over all Places purchased by the Consent of the Legislature of the State in which the Same shall be, for the Erection of Forts, Magazines, Arsenals, dock-Yards, and other needful Buildings;"

In other words, it doesn't authorize 'parks, forests, swamps, rivers, deserts, beaches, rock formations, habitat, and other forms of entertainment legislated by dark of night or by executive order.'

The founders wanted land to be private, held in families from generation to generation.

## http://www.fs.fed.us/rm/main/pubs/electronic.html

# General Technical Report RMRS-GTR-120



Forest Service Rocky Mountain Research Station

General Technical

Report RMRS-GTR-120 January 2004



#### Science Basis for Changing Forest Structure to Modify Wildfire Behavior and Severity

**U.S. Department of Agriculture Forest Service** 

January 2004

**Technical Editors:** 

Dr. Russell T. Graham, Rocky Mountain Research Station Dr. Sarah McCaffrey, North Central Research Station Dr. Theresa B. Jain, Rocky Mountain Research Station

Will be available from the Rocky Mountain Research Station, Fort Collins, CO

